# VER MONT

# Vermont Fish & Wildlife Department

# Ottauquechee River Streambank Management Area


#### **General Description**

The Ottauquechee River flows from the slopes of Killington Mountain eastward towards its confluence with the Connecticut River in Hartland, VT. Along the way, the river passes through the heart of the Green Mountains and is responsible for shaping numerous natural wonders in the state, including the iconic Quechee Gorge. In the headwater reaches, where Ottauquechee River SMA is located, the river contains a coldwater fishery of Brook and Brown Trout, as well as

White Sucker. Both parcels of the SMA, as well as Ottauquechee WMA further downstream, are perhaps best accessed by boat. Though not part of the SMA, further downstream the river is impounded by the North Hartland Dam, creating a reservoir fishery for Northern Pike, Largemouth Bass, Yellow Perch, and other species affiliated with lakes and ponds.



#### **Potential Target Species**



#### **Fishing Regulations**

https://www.eregulations.com/vermont/




#### **About Streambank Management Areas**

Streambank Management Areas were purchased by the Vermont Fish & Wildlife Department to ensure access to the state's rivers for angling and other recreation, and to improve habitat for aquatic species.

The following maps are for illustrative purposes only. No warranty as to the accuracy or the usefulness of the data is expressed or implied. The sign to the right indicates SMA lands.

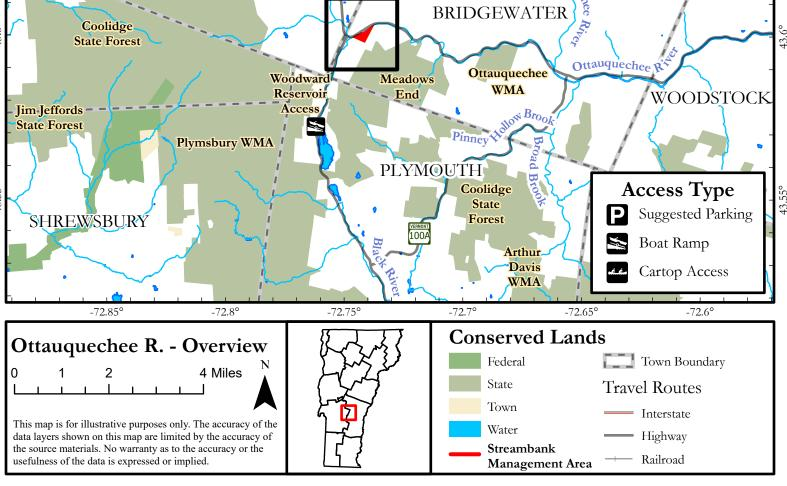




For more information regarding Ottauquechee River SMA, please contact the Roxbury Fisheries office at (802) 485-7566.

Stocking information for this river and other Vermont waterbodies: https://anrweb.vt.gov/FWD/FW/FishStockingSearch.aspx

#### Vermont Fish & Wildlife Department VERMONT Ottauquechee River Streambank Management Area **AGENCY OF NATURAL RESOURCES** -72.85° -72.8° CHITTENDEN White River GREEN STOCKBRIDGE MOUNTAIN Silver Lake NATIONAL State Park **FOREST BARNARD** Vewell Colton Pond WMA Access Map 1 MENDON State Park GREEN MOUNTAIN KILLINGTON / NATIONAL **FOREST** Map 2 BRIDGEWATER Coolidge State Forest Ottauquechee R Ottauquechee Woodward Meadows WMA Reservoir End WOODSTOCK Jim-Jeffords **State Forest** Pinney Plymsbury WMA **PLYMOUTH Access Type** Coolidge State Suggested Parking SHREWSBUR Forest Boat Ramp Arthur

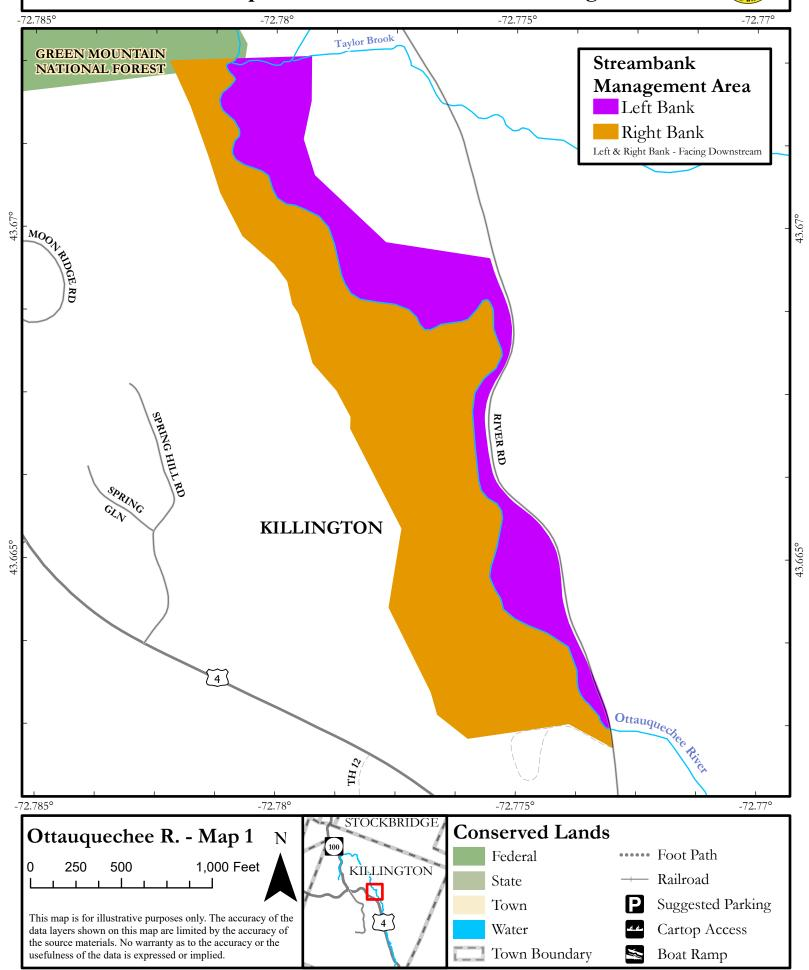


# VERMONT AGENCY OF NATURAL RESOURCES

## Vermont Fish & Wildlife Department

# Ottauquechee River Streambank Management Area





# VERMONT AGENCY OF NATURAL RESOURCES

### Vermont Fish & Wildlife Department

# Ottauquechee River Streambank Management Area



