Vermont Fish & Wildlife Department



Otter Creek Streambank Management Area

General Description

Otter Creek is the longest river in Vermont, stretching just over 100 miles from Dorset north to where it empties into Lake Champlain in Ferrisburgh. The headwater reaches support coldwater fisheries of species such as Brook, Brown, and Rainbow Trout. The lower reaches feature these coldwater species as well as warmwater species like Smallmouth Bass, Northern Pike, and many species, like Bowfin and Crappie, from Lake Champlain. Though several dams exclude these lake species from Otter Creek SMA, a diverse mix of warmand coldwater fish remain in this middle section of the river. Many other State lands give additional access to Otter Creek. Pomainville, Clarendon Gorge, Tinmouth Channel, Brandon Swamp, Cornwall Swamp, Otter Creek, and Lower Otter Creek WMAs are all situated on Otter Creek or its tributaries.



Potential Target Species

Smallmouth Bass
Rainbow Trout
Brook Trout
Brown Trout
Rock Bass
Yellow Perch
White/Longnose Sucker
Brown Bullhead
Fallfish
Northern Pike
Bluegill
Pumpkinseed

Yellow Perch



Fishing Regulations

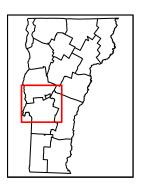
https://www.eregulations.com/vermont/




About Streambank Management Areas

Streambank Management Areas were purchased by the Vermont Fish & Wildlife Department to ensure access to the state's rivers for angling and other recreation, and to improve habitat for aquatic species.

The following maps are for illustrative purposes only. No warranty as to the accuracy or the usefulness of the data is expressed or implied. The sign to the right indicates SMA lands.



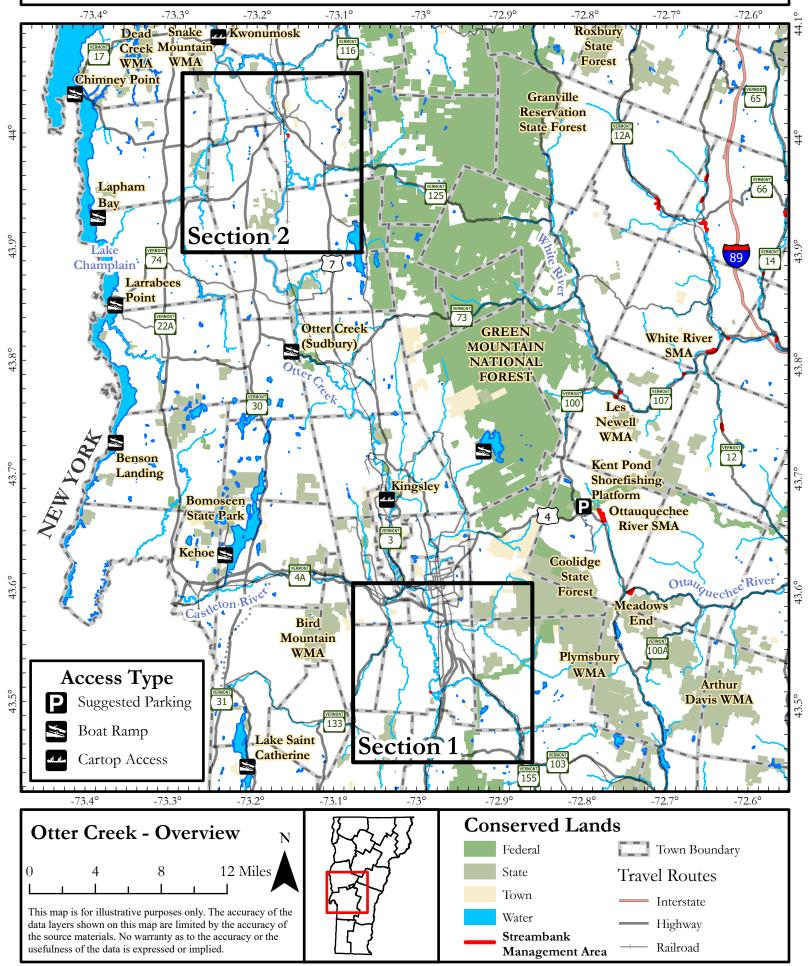


For more information regarding Otter Creek SMA, please contact the Rutland Fisheries office at (802) 786-0040.

Stocking information for this river and other Vermont waterbodies: https://anrweb.vt.gov/FWD/FW/FishStockingSearch.aspx

Vermont Fish & Wildlife Department





Vermont Fish & Wildlife Department



Otter Creek Streambank Management Area

Section 1

General Description


Section 1 of Otter Creek SMA consists of a single parcel near the confluence of Otter Creek and the Mill River in Clarendon. While the fishing at the parcel itself is underwhelming, those able to travel a short distance up- or downstream will find bountiful coldwater fisheries. Brook, Brown, and Rainbow Trout are common, as are Yellow Perch, White and Longnose Sucker, Fallfish, and Smallmouth Bass. Lower Clarendon Gorge State Forest and Clarendon Gorge WMA, a short paddle east along the Mill River, are both also great options to access the river.



Potential Target Species

Rainbow Trout
Brook Trout
Brown Trout
Yellow Perch
White/Longnose Sucker
Fallfish
Smallmouth Bass





Fishing Regulations

https://www.eregulations.com/vermont/



About Streambank Management Areas

Streambank Management Areas were purchased by the Vermont Fish & Wildlife Department to ensure access to the state's rivers for angling and other recreation, and to improve habitat for aquatic species.

The following maps are for illustrative purposes only. No warranty as to the accuracy or the usefulness of the data is expressed or implied. The sign to the right indicates SMA lands.



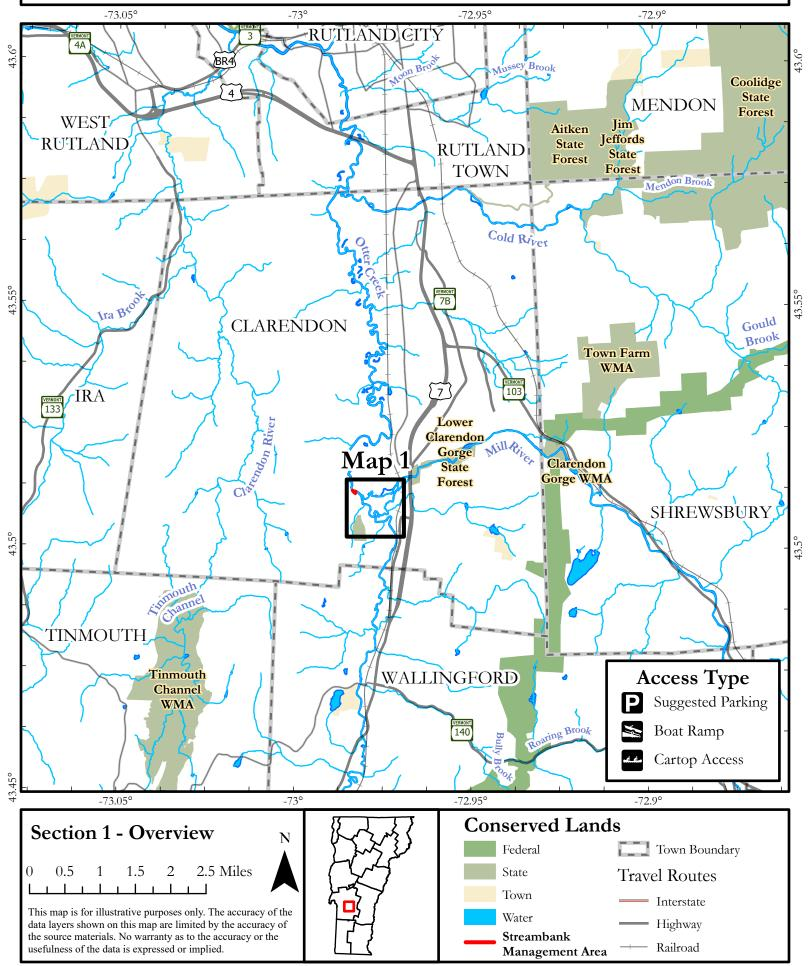


For more information regarding Otter Creek SMA, please contact the Rutland Fisheries office at (802) 786-0040.

Stocking information for this river and other Vermont waterbodies: https://anrweb.vt.gov/FWD/FW/FishStockingSearch.aspx

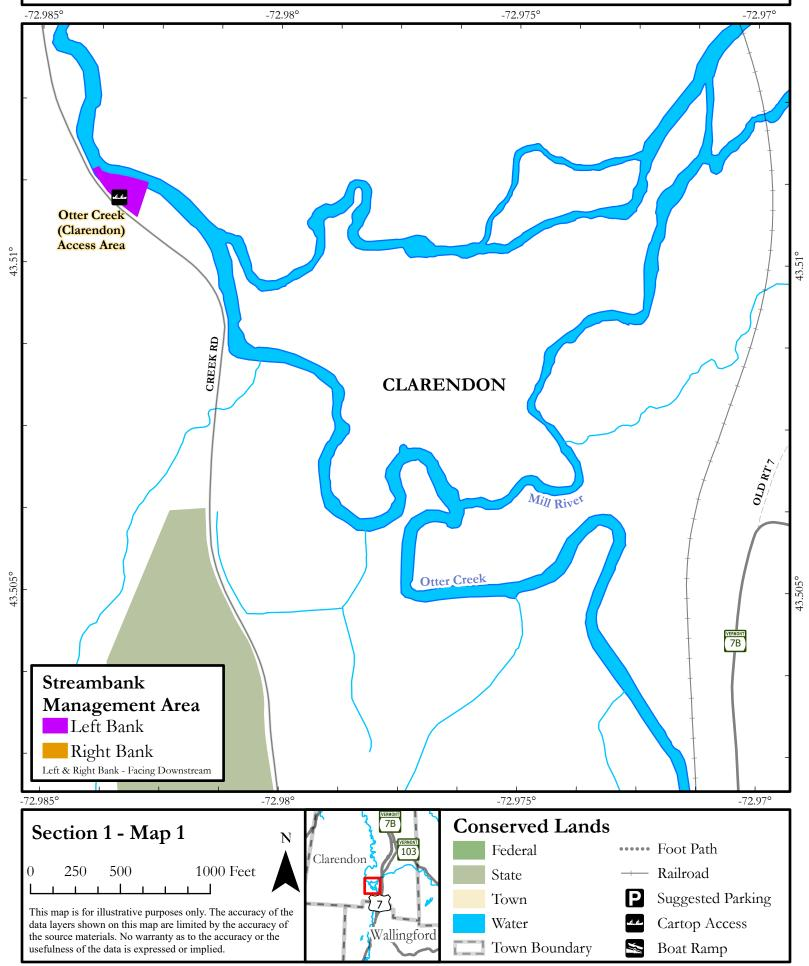
Vermont Fish & Wildlife Department





Vermont Fish & Wildlife Department





Vermont Fish & Wildlife Department



Otter Creek Streambank Management Area

Section 2

General Description

Otter Creek SMA Section 2 provides access to Otter Creek as it flows through Middlebury. Although this stretch of the mainstem of Otter Creek remains relatively warm, many small, coldwater tributaries provide ample spawning opportunity for trout as well. This creates a unique fishery with wild adult coldwater fish mixing with warmwater fish. Some of the largest trout in Otter Creek are found in this stretch, fed by abundant Fallfish and often targeted in tailwaters just below dams. Northern Pike and Smallmouth Bass are other popular target species.



Potential Target Species

Smallmouth Bass
Rock Bass
Yellow Perch
White/Longnose Sucker
Brown Bullhead
Fallfish
Northern Pike
Bluegill
Pumpkinseed
Rainbow Trout
Brown Trout

Brook Trout









Fishing Regulations

https://www.eregulations.com/vermont/



About Streambank Management Areas

Streambank Management Areas were purchased by the Vermont Fish & Wildlife Department to ensure access to the state's rivers for angling and other recreation, and to improve habitat for aquatic species.

The following maps are for illustrative purposes only. No warranty as to the accuracy or the usefulness of the data is expressed or implied. The sign to the right indicates SMA lands.



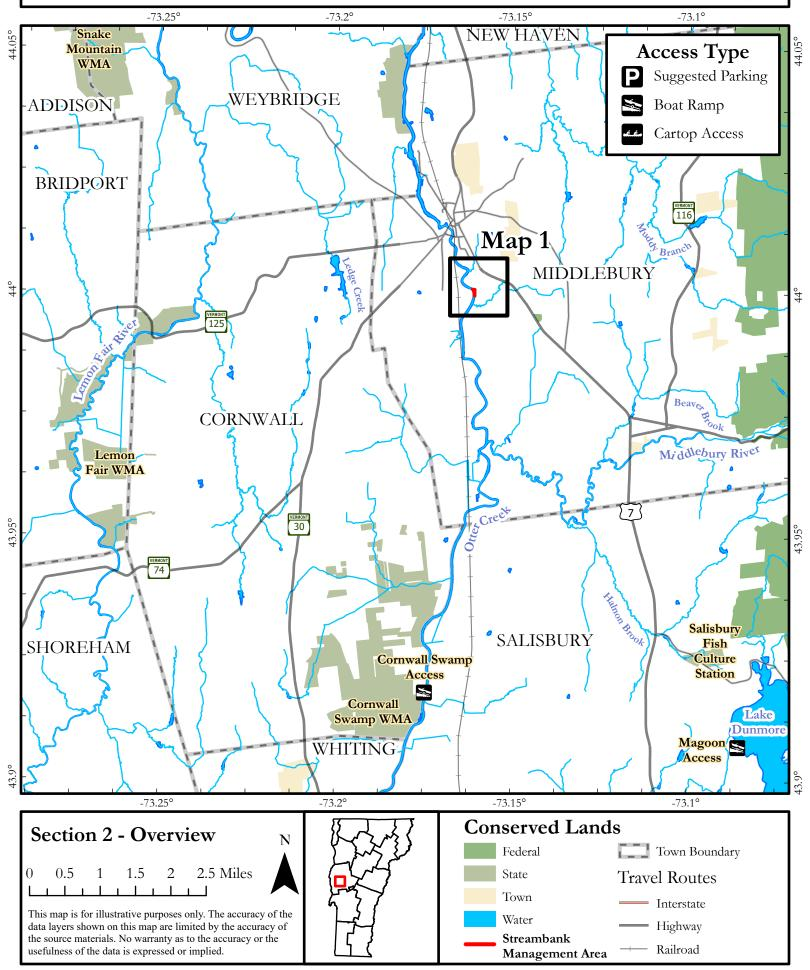


For more information regarding Otter Creek SMA, please contact the Rutland Fisheries office at (802) 786-0040.

Stocking information for this river and other Vermont waterbodies: https://anrweb.vt.gov/FWD/FW/FishStockingSearch.aspx

Vermont Fish & Wildlife Department





Vermont Fish & Wildlife Department



