

White River

Streambank Management Area

General Description


The White River is a major tributary of the Connecticut River in Central Vermont. Originating in the Green Mountains, its watershed spans nearly 710 square miles, draining water from 29 Vermont towns across 5 counties. The mainstem of the river flows 59 miles from Ripton, VT to its confluence with the Connecticut River in Hartford. The White River has five major tributaries: the First, Second, Third, and West Branches, along with the Tweed River. Many warm and coolwater fish species can be found within the mainstem, including Smalmouth Bass, Fallfish, and White Sucker. Colder sections and tributaries offer Brook, Brown, and Rainbow Trout fishing opportunities. It's even possible to find species like American Eel and Walleye near the White River's confluence with the Connecticut River.



Potential Target Species

Brook Trout
Rainbow Trout
Brown Trout
Smallmouth Bass
White Sucker
Fallfish
Walleye









Fishing Regulations

https://www.eregulations.com/vermont/




About Streambank Management Areas

Streambank Management Areas were purchased by the Vermont Fish & Wildlife Department to ensure access to the state's rivers for angling and other recreation, and to improve habitat for aquatic species.

The following maps are for illustrative

purposes only. No warranty as to the accuracy or the usefulness of the data is expressed or implied. The sign to the right indicates SMA lands.



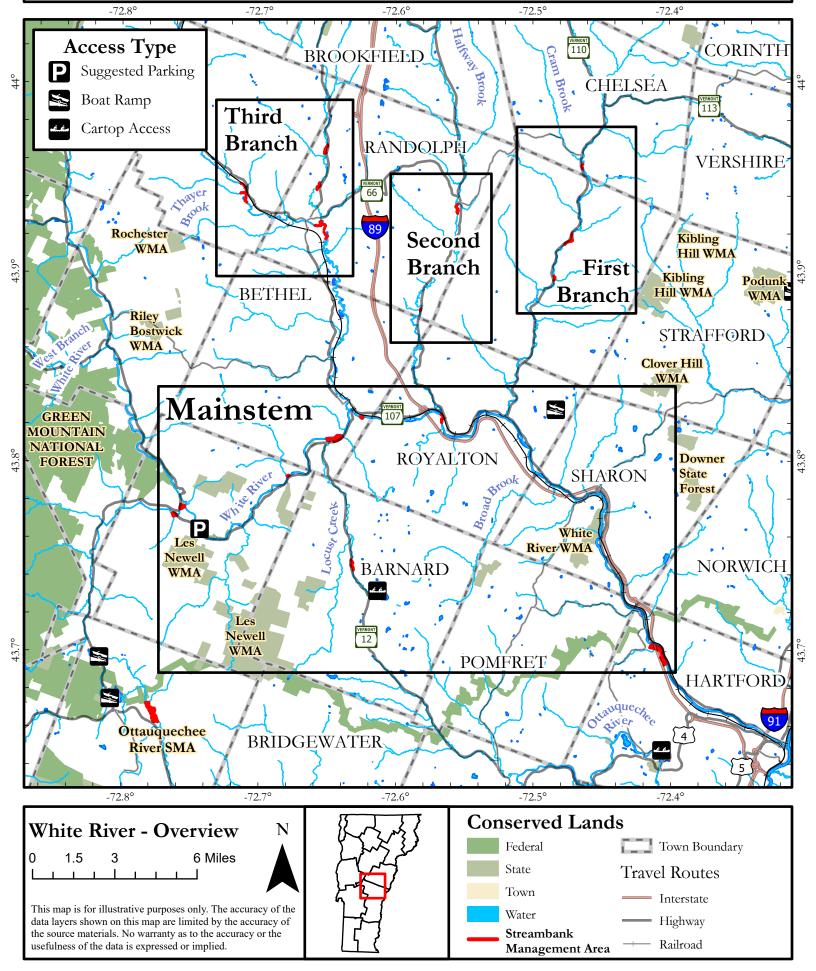


For more information regarding Winooski River SMA, please contact the Roxbury Fisheries office at (802) 485-7566.

Stocking information for this river and other Vermont waterbodies: https://anrweb.vt.gov/FWD/FW/FishStockingSearch.aspx

Vermont Fish & Wildlife Department







White River

Streambank Management Area

Mainstem

General Description

The mainstem of the White River flows south and east from its headwaters in Ripton to its confluence with the Connectiocut River in Hartford, VT. The upper watershed drains roughly 50,000 acres of the Green Mountain National Forest. Many warmwater fish species can be found within the mainstem, including Smalmouth Bass, Fallfish, and White Sucker. Colder sections and tributaries offer Brook, Brown, and Rainbow Trout fishing opportunities. Walleye can be found from Sharon downstream to the Connecticut River.





Potential Target Species

Brook Trout
Rainbow Trout
Brown Trout
Smallmouth Bass
White Sucker
Fallfish
Walleye
Smallmouth Bass









Fishing Regulations

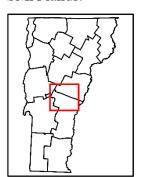
https://www.eregulations.com/vermont/



About Streambank Management Areas

Streambank Management Areas were purchased by the Vermont Fish & Wildlife Department to ensure access to the state's rivers for angling and other recreation, and to improve habitat for aquatic species.

The following maps are for illustrative purposes only. No warranty as to the accuracy or the usefulness of the data is expressed or implied. The sign to the right indicates SMA lands.



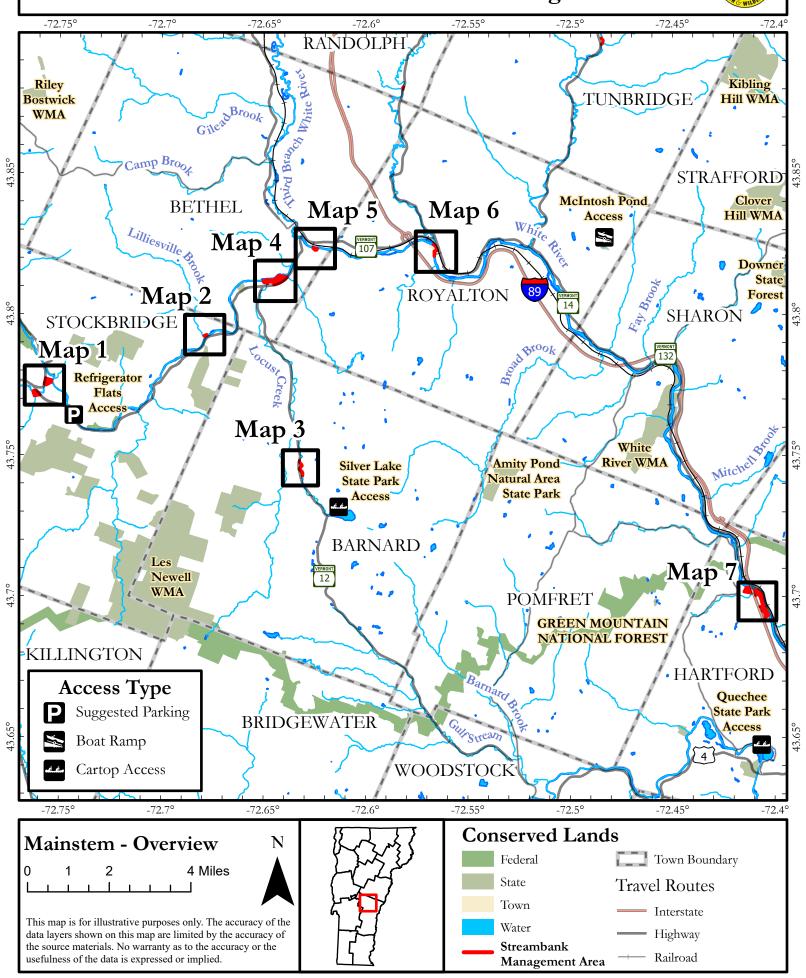


For more information regarding Winooski River SMA, please contact the Roxbury Fisheries office at (802) 485-7566.

Stocking information for this river and other Vermont waterbodies: https://anrweb.vt.gov/FWD/FW/FishStockingSearch.aspx

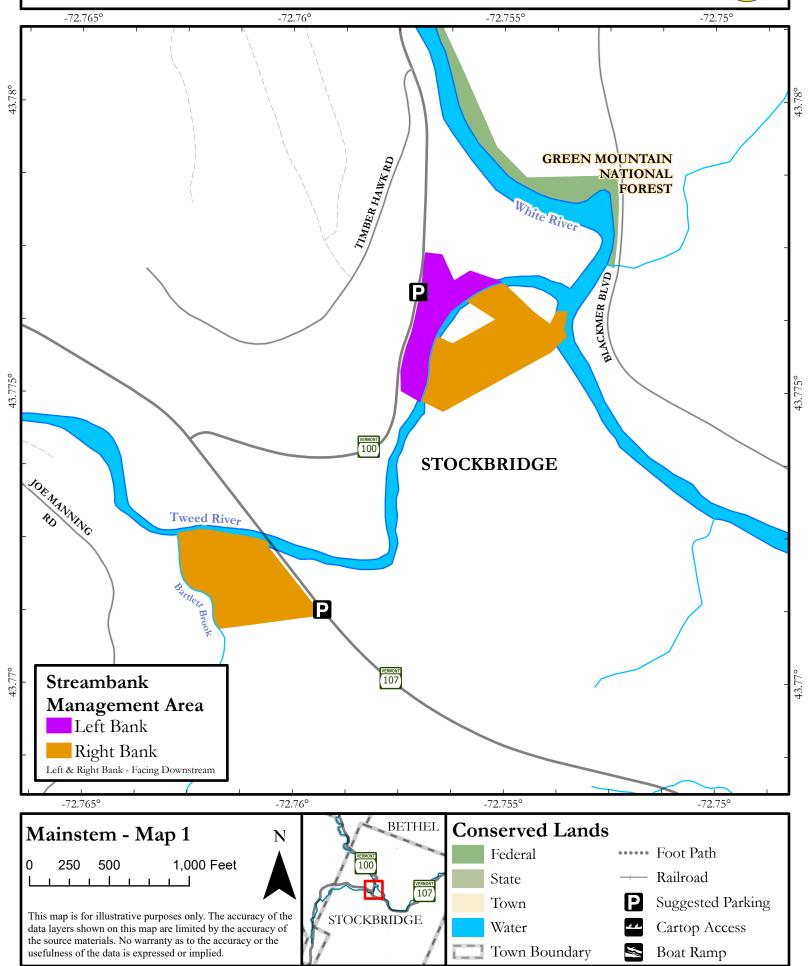
Vermont Fish & Wildlife Department





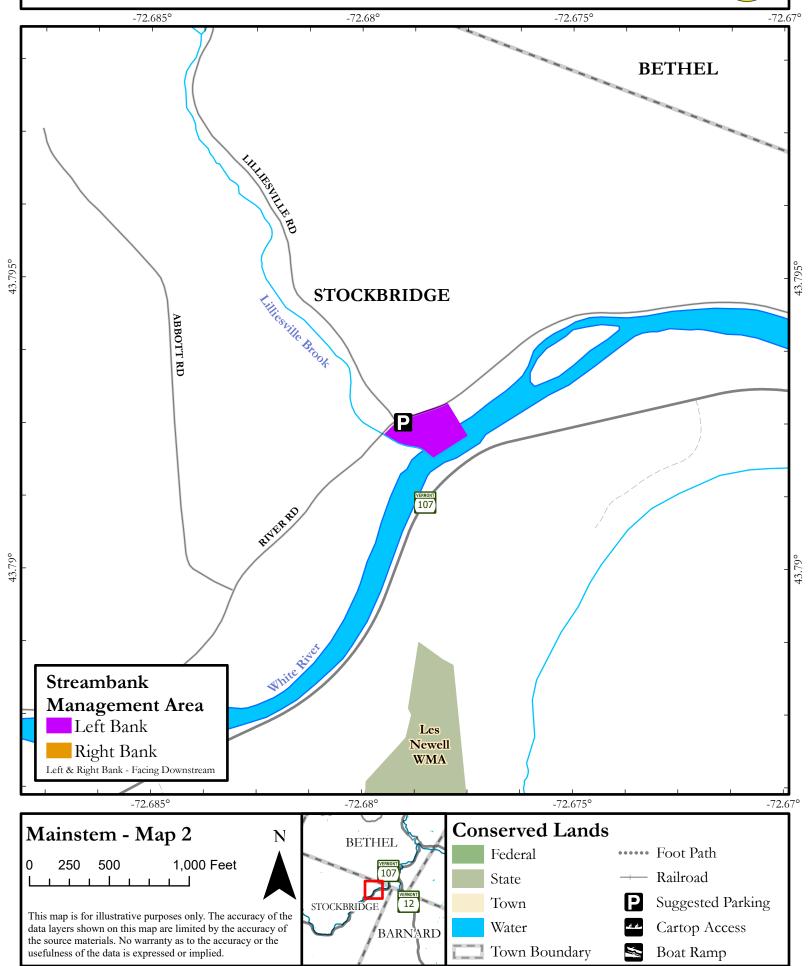
Vermont Fish & Wildlife Department





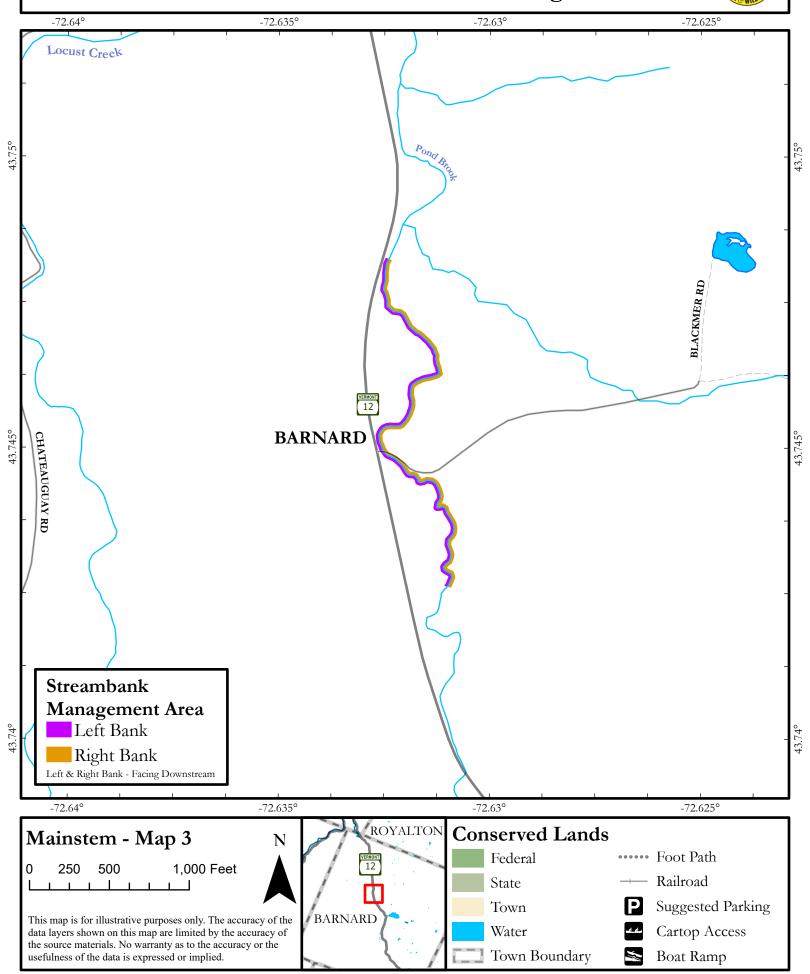
Vermont Fish & Wildlife Department





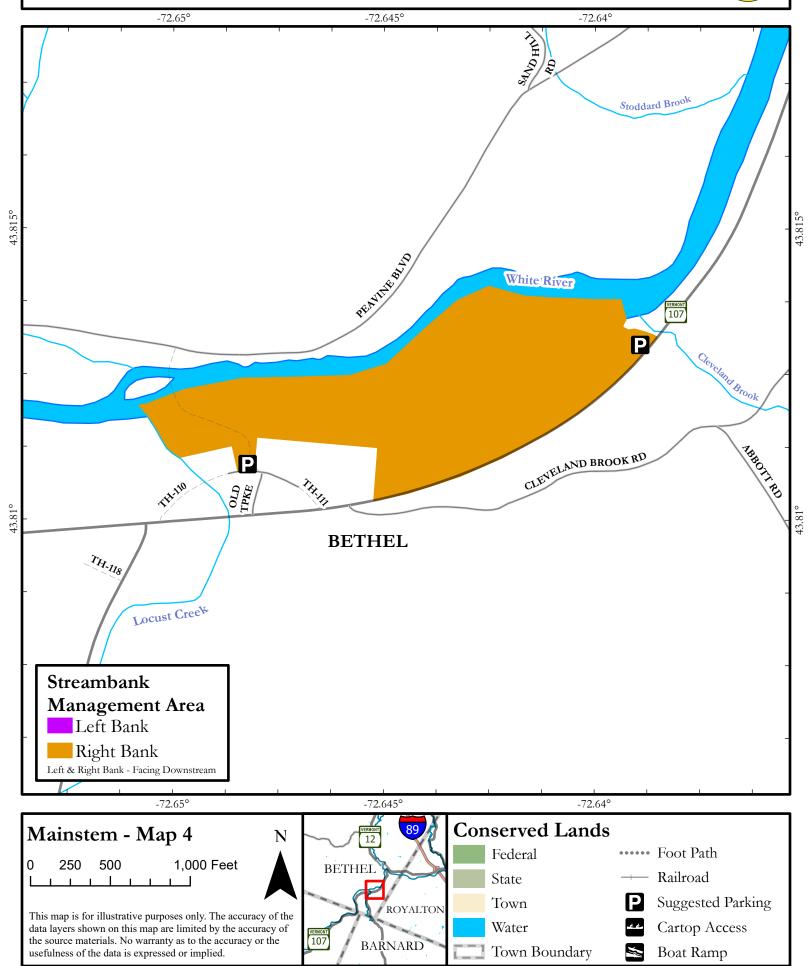
Vermont Fish & Wildlife Department





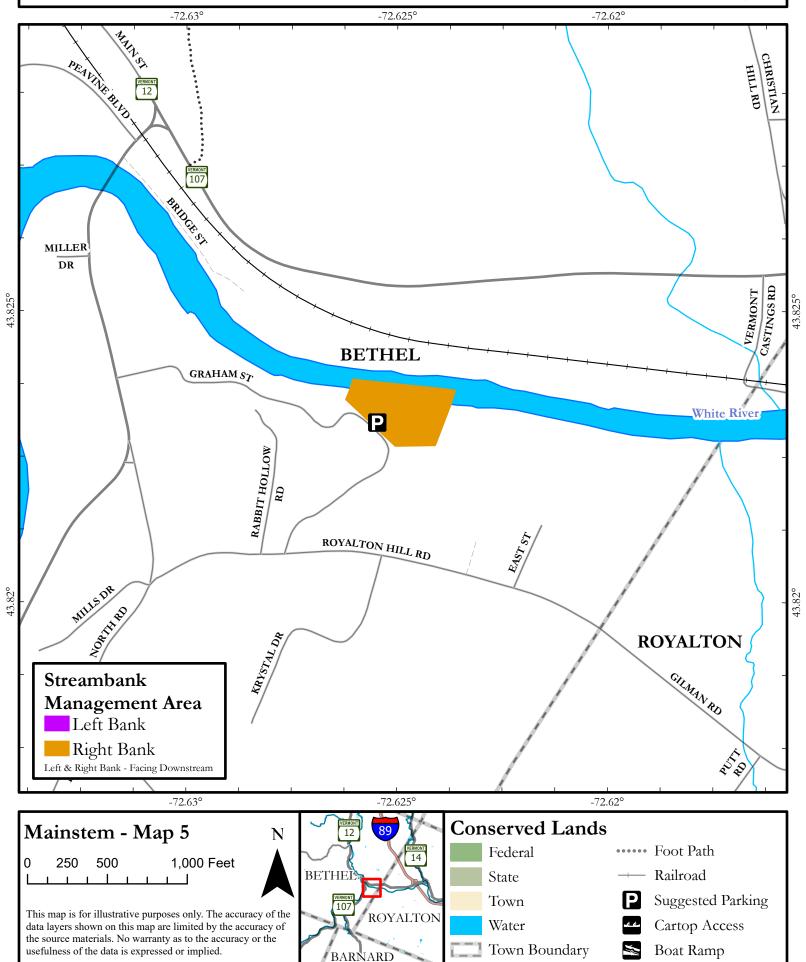
Vermont Fish & Wildlife Department





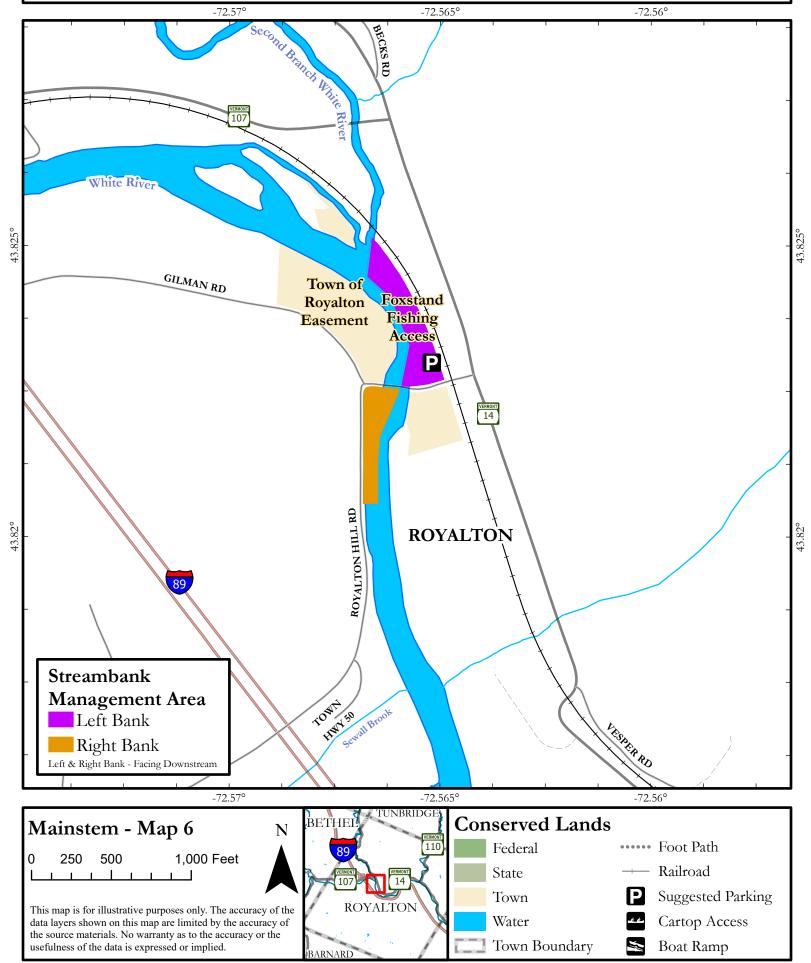
Vermont Fish & Wildlife Department





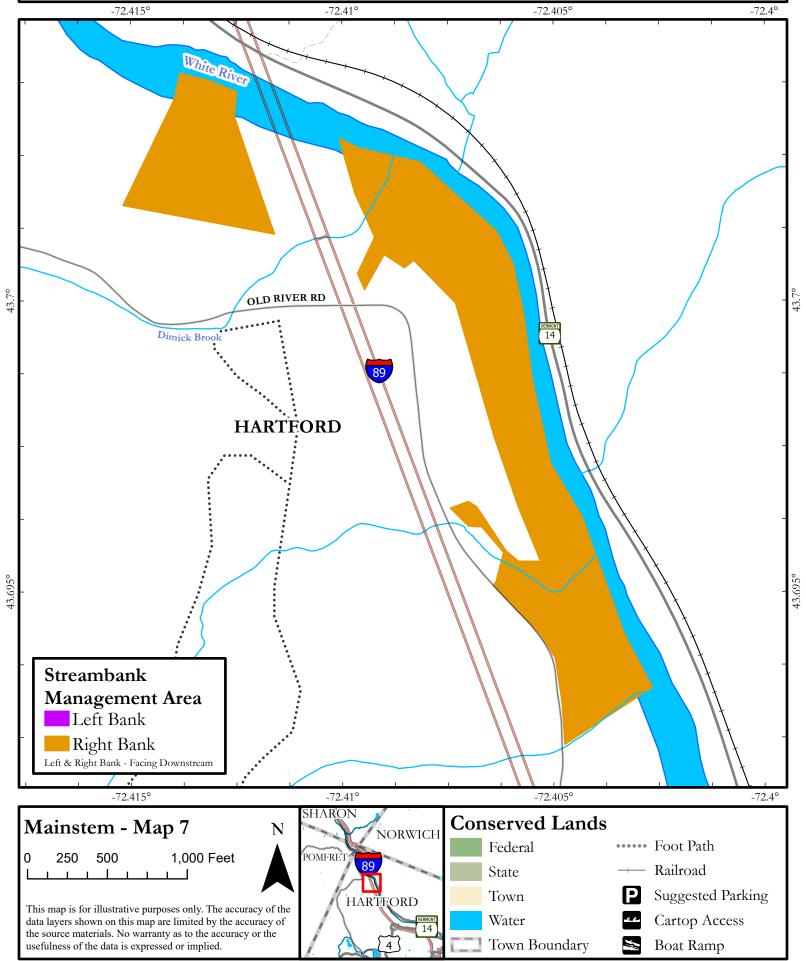
Vermont Fish & Wildlife Department





Vermont Fish & Wildlife Department







White River

Streambank Management Area First Branch

General Description

The First Branch originates near the town of Washington and flows southerly through the towns of Chelsea and Tunbridge until it eventually empties into the mainstem near Royalton. Route 110 runs along the entirety of the first branch until it's intersection with Route 14 at the mainstem. Over it's course, the First Branch descends nearly 1600' in elevation; as such, the watershed is ripe with fast-moving mountain streams perfect for any Brook Trout fishing enthusiast. The First Branch is also supplemented with Rainbow Trout stockings.



Potential Target Species

Brook Trout Rainbow Trout Longnose/White Sucker







Fishing Regulations

https://www.eregulations.com/vermont/




About Streambank Management Areas

Streambank Management Areas were purchased by the Vermont Fish & Wildlife Department to ensure access to the state's rivers for angling and other recreation, and to improve habitat for aquatic species.

The following maps are for illustrative purposes only. No warranty as to the accuracy or the usefulness of the data is expressed or implied. The sign to the right indicates SMA lands.





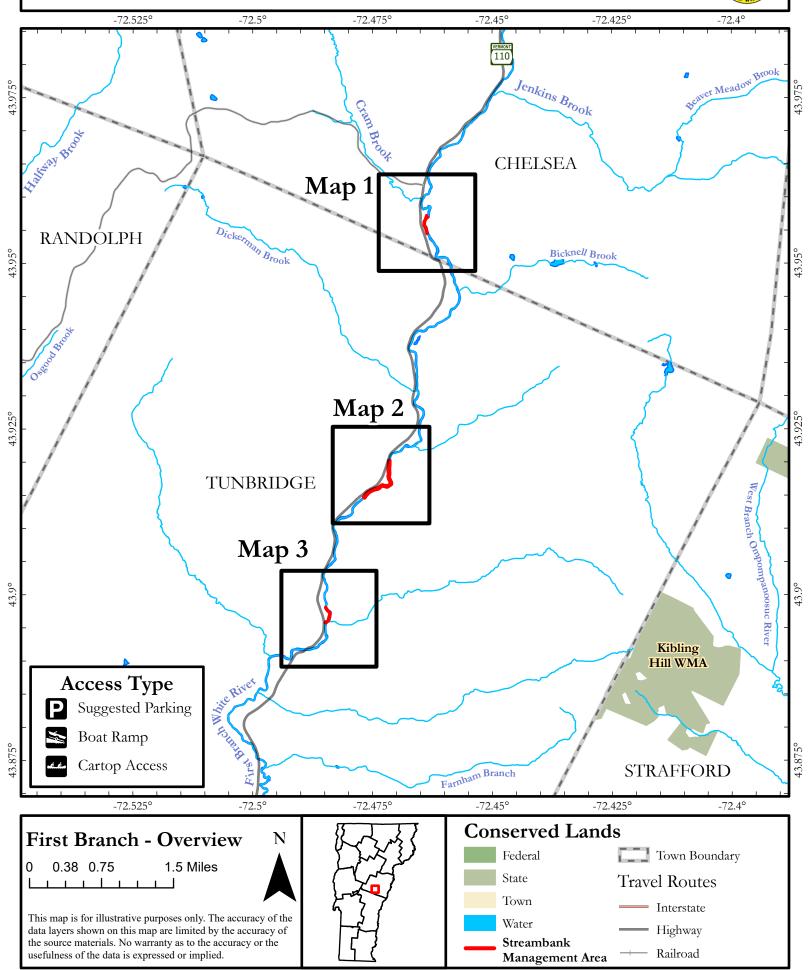
For more information regarding Winooski River SMA, please contact the Roxbury Fisheries office at (802) 485-7566.

Stocking information for this river and other Vermont waterbodies: https://anrweb.vt.gov/FWD/FW/FishStockingSearch.aspx

Master Angler program info and entries from this river: https://vtfishandwildlife.com/fish/fishing-events-and-programs/master-angler-program

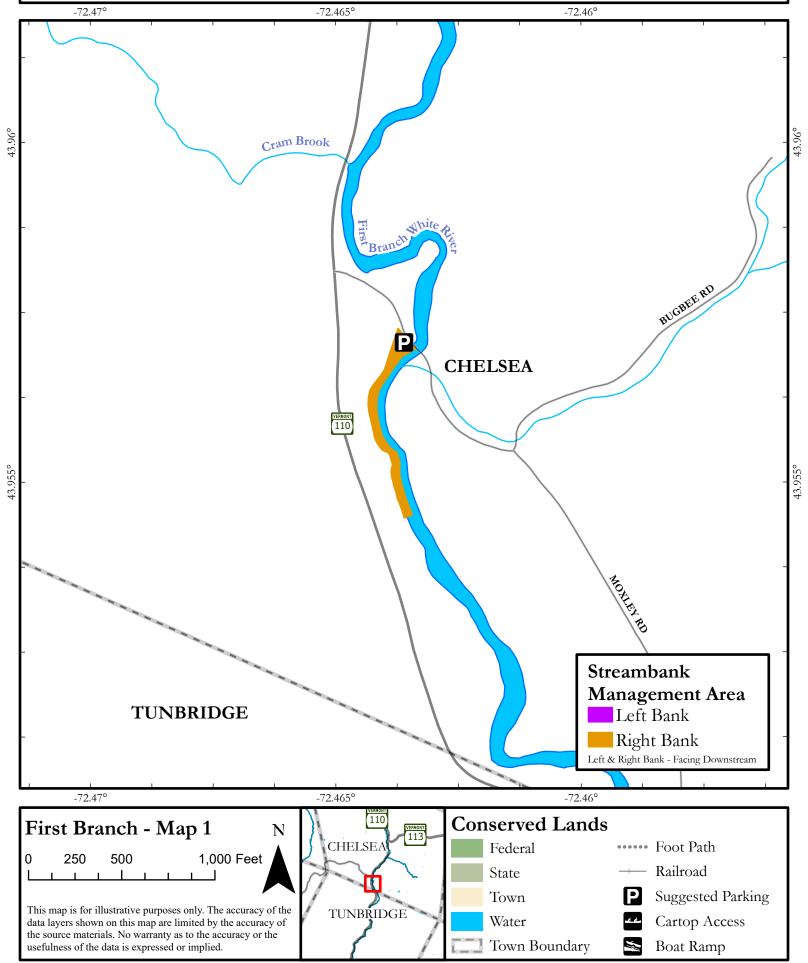
Vermont Fish & Wildlife Department





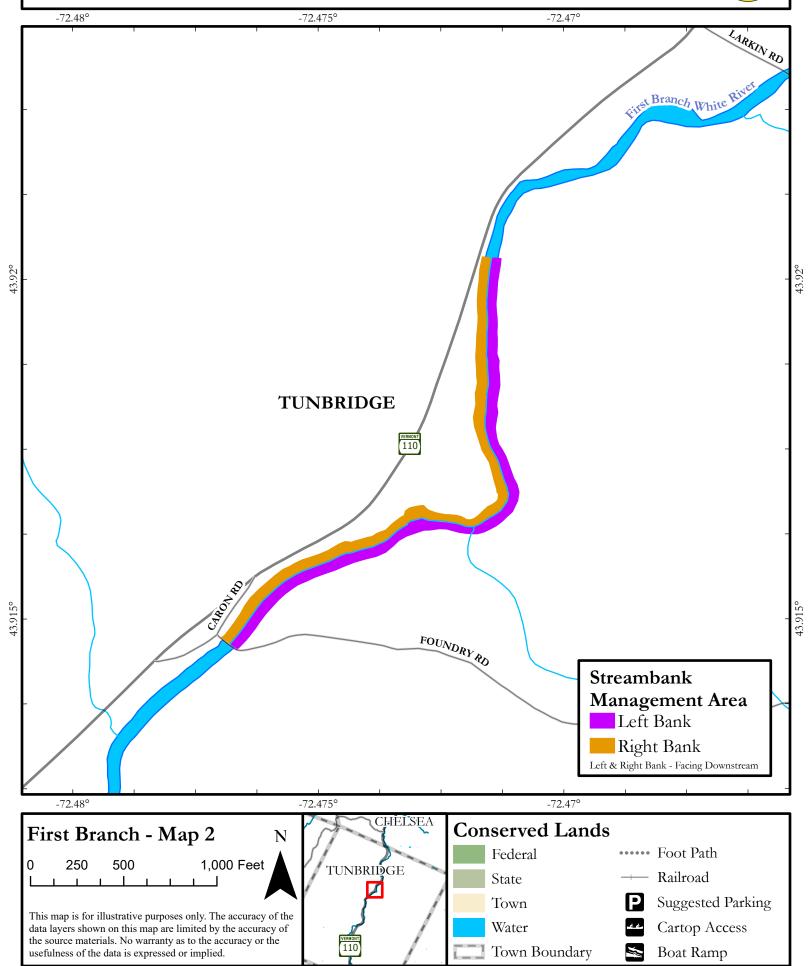
Vermont Fish & Wildlife Department





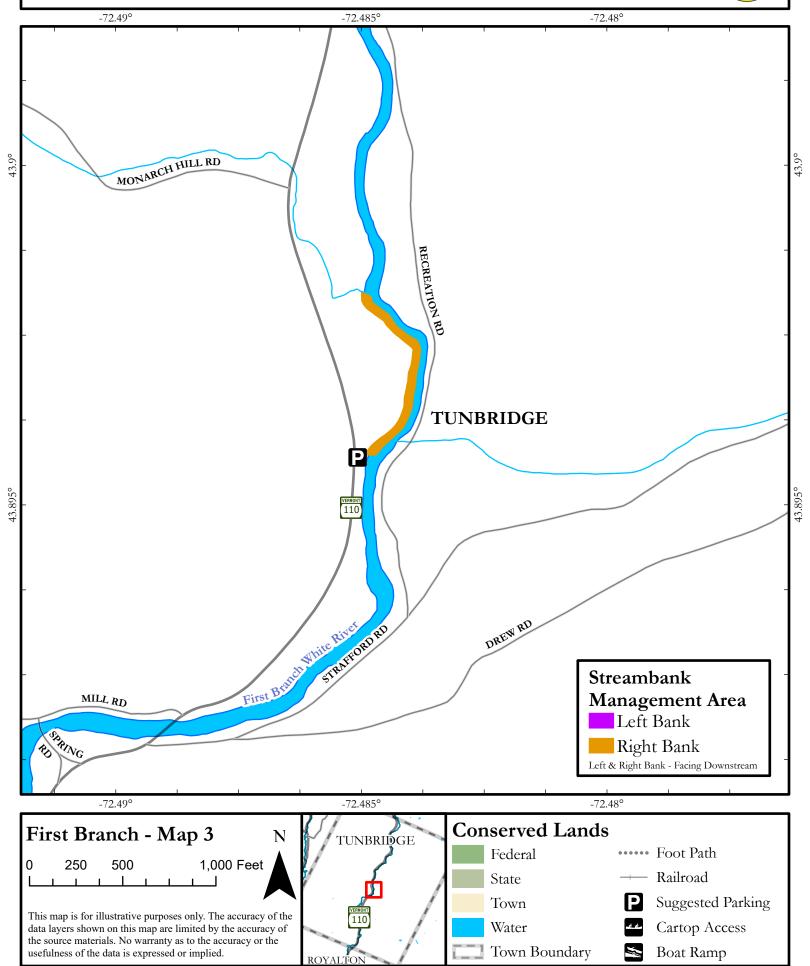
Vermont Fish & Wildlife Department





Vermont Fish & Wildlife Department







White River

Streambank Management Area Second Branch


General Description

Route 14 follows the Second Branch of the White River from Brookfield south to its confluence with the mainstem in South Royalton. Although dams and past land use impede the passage of fish upstream from the main stem, tributaries feed cold water into the Second Branch and sustain wild, naturally producing Brook Trout populations. Other stream species, such as Longnose Sucker, can also be found in the Second Branch.



Potential Target Species

Brook Trout Longnose/White Sucker



Fishing Regulations

https://www.eregulations.com/vermont/



About Streambank Management Areas

Streambank Management Areas were purchased by the Vermont Fish & Wildlife Department to ensure access to the state's rivers for angling and other recreation, and to improve habitat for aquatic species.

The following maps are for illustrative purposes only. No warranty as to the accuracy or the usefulness of the data is expressed or implied. The sign to the right indicates SMA lands.



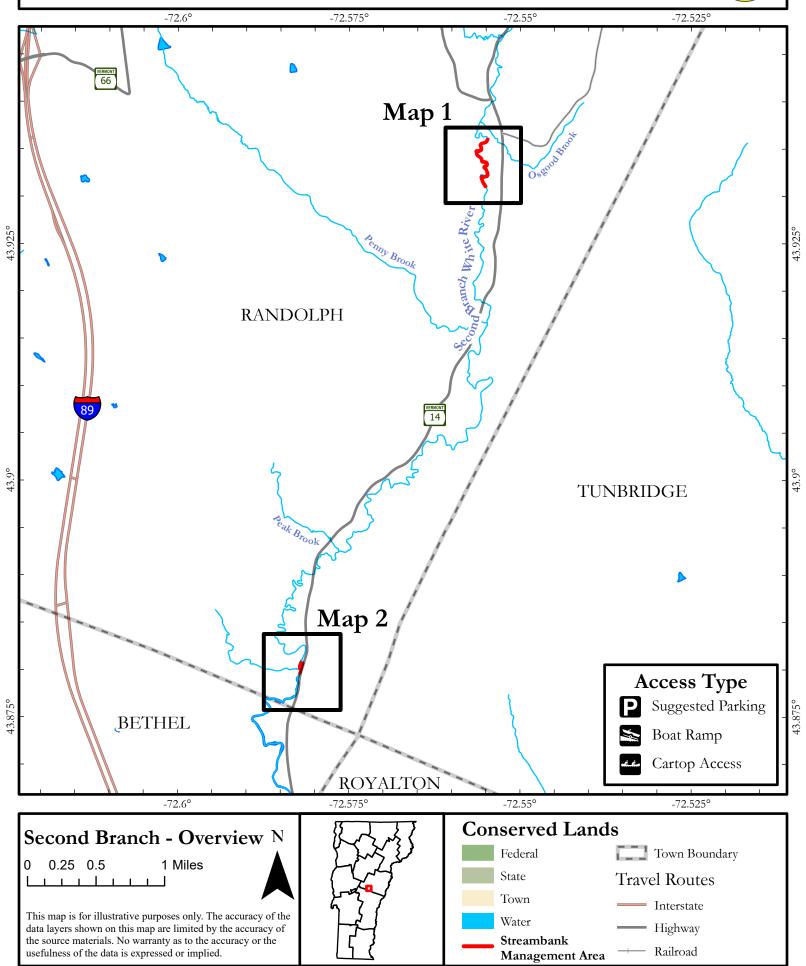


For more information regarding Winooski River SMA, please contact the Roxbury Fisheries office at (802) 485-7566.

Stocking information for this river and other Vermont waterbodies: https://anrweb.vt.gov/FWD/FW/FishStockingSearch.aspx

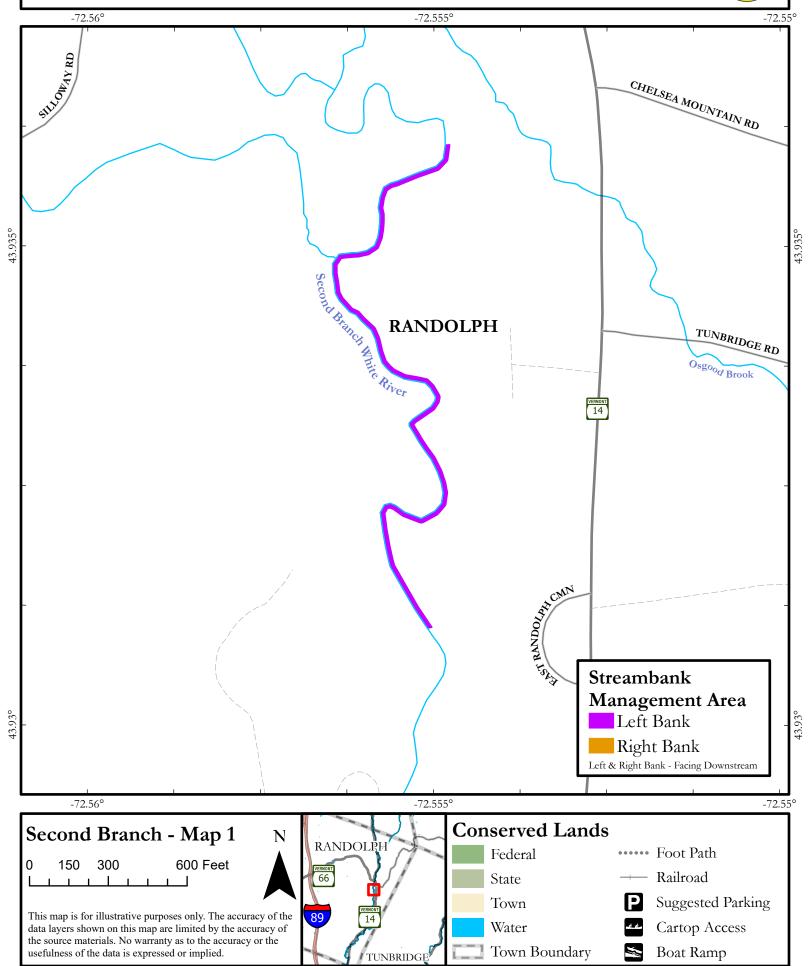
Vermont Fish & Wildlife Department





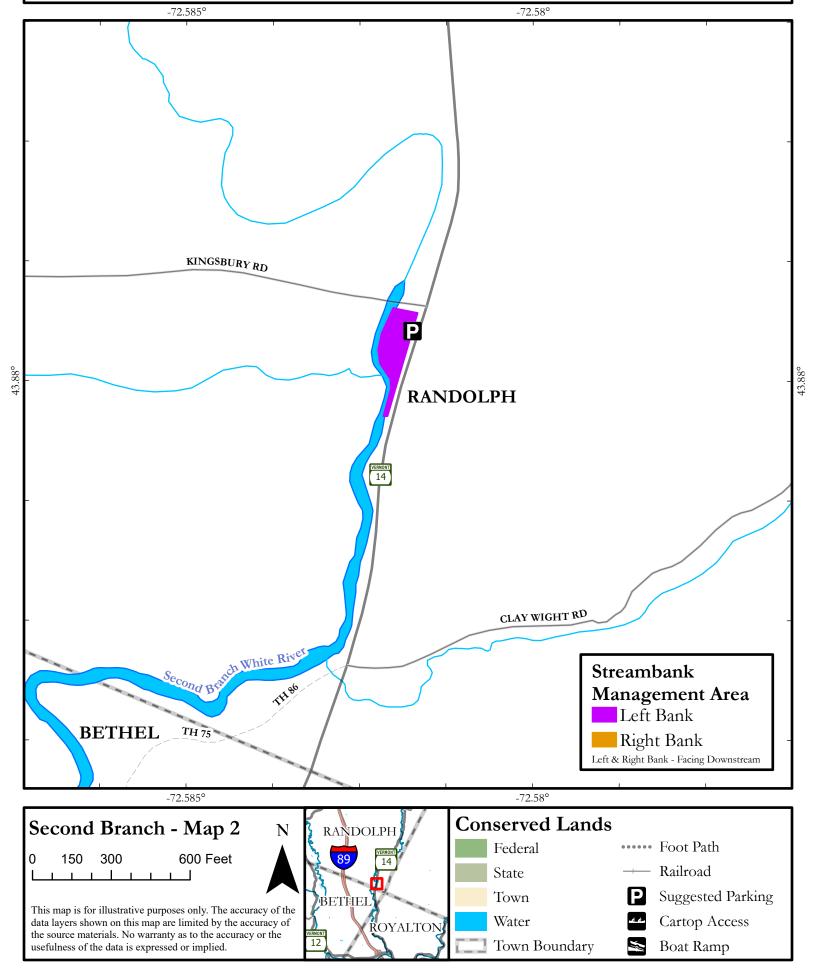
Vermont Fish & Wildlife Department













White River

Streambank Management Area Third Branch

General Description


The Third Branch of the White River, which flows south from Roxbury to Bethel, provides the water source necessary to operate the Roxbury Fish Culture Station. Routes 12 and 12a run along the entirety of the Third Branch. Upstream reaches of the Third Branch provide opportunities to catch Brook, Brown, and Rainbow Trout, along with other Master Angler species such as White and Longnose Sucker.



Potential Target Species

Brook Trout Rainbow Trout Brown Trout Longnose/White Sucker





Fishing Regulations

https://www.eregulations.com/vermont/




About Streambank Management Areas

Streambank Management Areas were purchased by the Vermont Fish & Wildlife Department to ensure access to the state's rivers for angling and other recreation, and to improve habitat for aquatic species.

The following maps are for illustrative purposes only. No warranty as to the accuracy or the usefulness of the data is expressed or implied. The sign to the right indicates SMA lands.





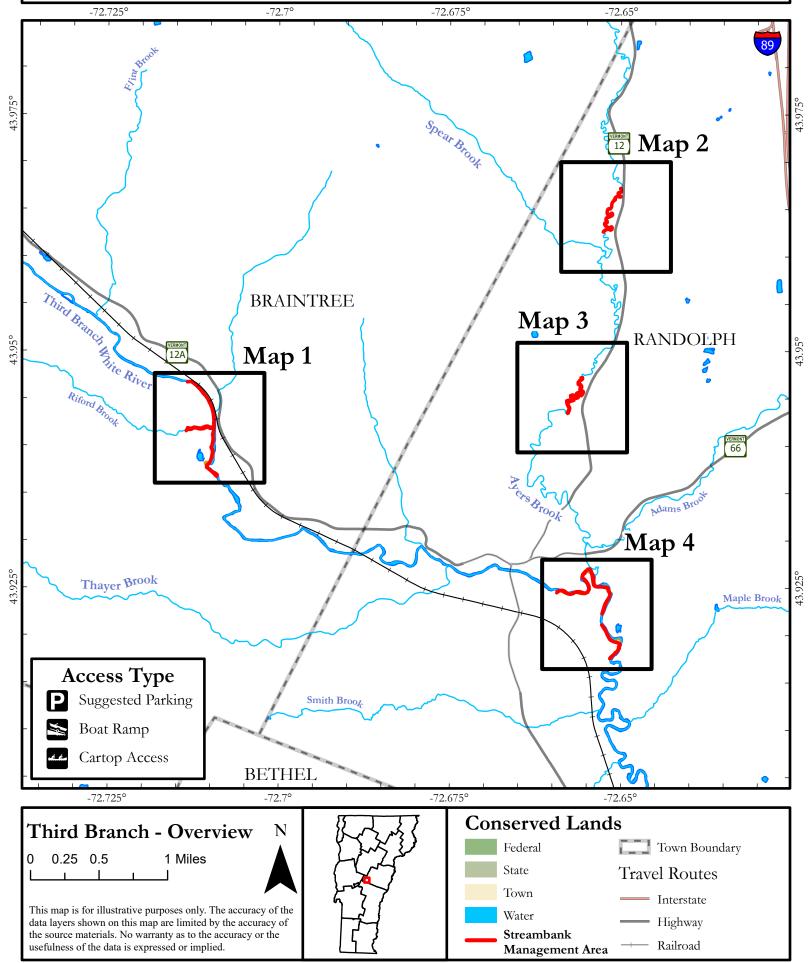
For more information regarding White River SMA, please contact the Roxbury Fisheries office at (802) 485-7566.

Stocking information for this river and other Vermont waterbodies: https://anrweb.vt.gov/FWD/FW/FishStockingSearch.aspx

Master Angler program info and entries from this river: https://vtfishandwildlife.com/fish/fishing-events-and-programs/master-angler-program

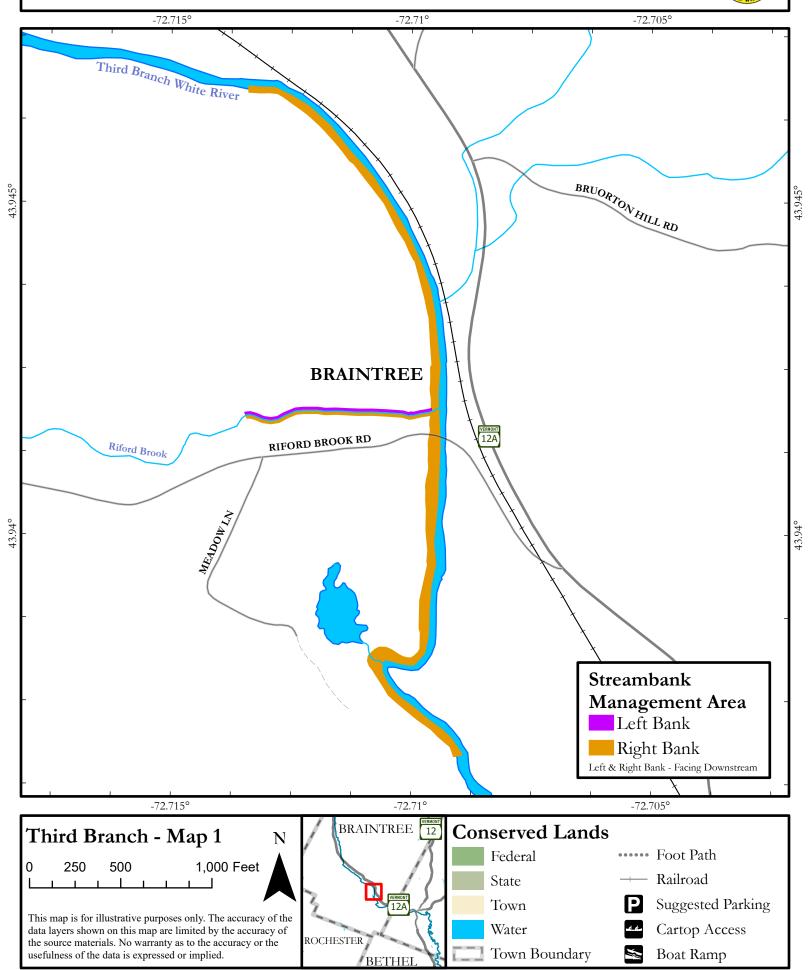
Vermont Fish & Wildlife Department





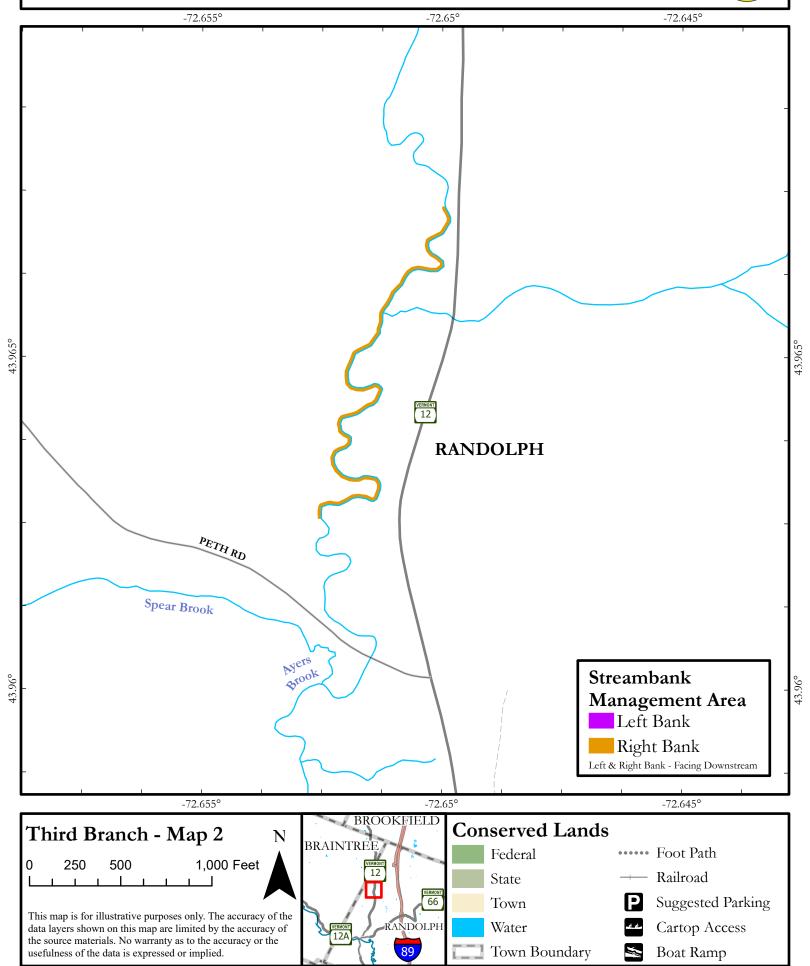
Vermont Fish & Wildlife Department





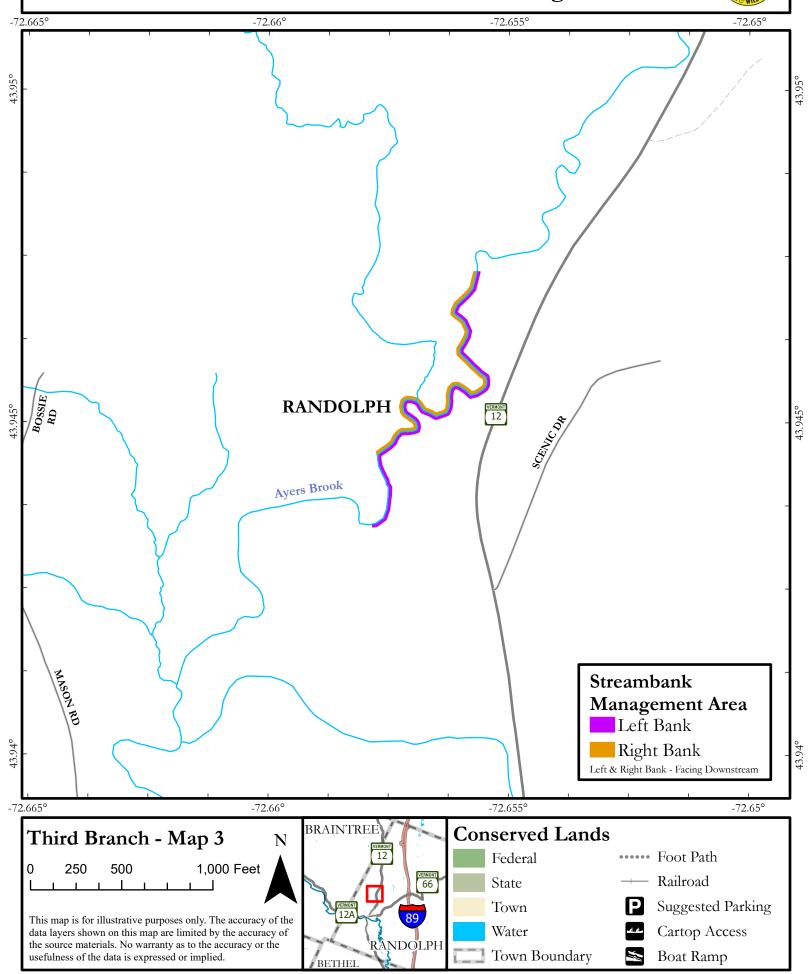
Vermont Fish & Wildlife Department





Vermont Fish & Wildlife Department





Vermont Fish & Wildlife Department



